# KITTITAS COUNTY

#### KITTITAS COUNTY COMMUNITY DEVELOPMENT SERVICES

411 N. Ruby St., Suite 2, Ellensburg, WA 98926 CDS@CO.KITTITAS.WA.US Office (509) 962-7506

Fax (509) 962-7682

"Building Partnerships - Building Communities"

## PARCEL COMBINATION APPLICATION


(The process of combining two or more parcels, per KCC Title 16)

Please type or print clearly in ink. Attach additional sheets as necessary. Pursuant to KCC 15A.03.040, a complete application is determined within 28 days of receipt of the application submittal packet and fee. The following items must be attached to the application packet.

#### REQUIRED ATTACHMENTS

Note: a	separa	te application must be filed for <u>each</u> combination request.						
	-	NITT						
Ø	Unifie	d Site Plan of existing lot lines and proposed lot lines with distances of all existing structures, access points,						
_	wen no	caes and sepur orannelds.						
		ures of all property owners.						
		descriptions of the proposed lots.						
<i>,</i>		t narrative description including at minimum the following information: project size, location, water supply,						
_		e disposal and all qualitative features of the proposal; include every element of the proposal in the description.						
		eceipt (full-year taxes must be paid in full)						
		Checklist (if not exempt per KCC 15.04 or WAC 197-11-800)						
	0	Please pick up a copy of the SEPA Checklist if required)						
Q Q	OPTIONAL ATTACHMENTS  An original survey of the current lot lines. (Please do not submit a new survey of the proposed adjusted or new parcels until after preliminary approval has been issued.)  Assessor Compas Information about the parcels.							
		APPLICATION FEE:						
	590.00	Community Development Services						
	50.00	Public Works						
\$7	740.00	Total fees due for this application (Check made payable to KCCDS)						

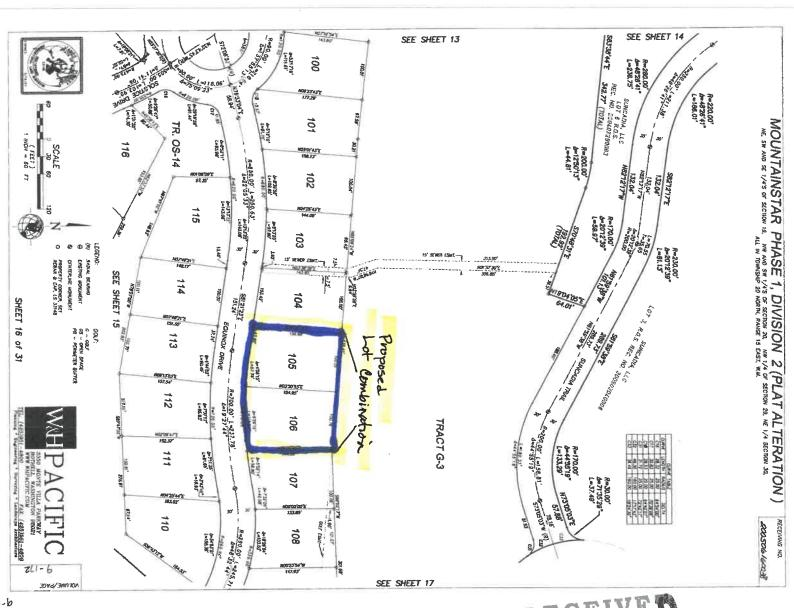
#### FOR STAFF USE ONLY



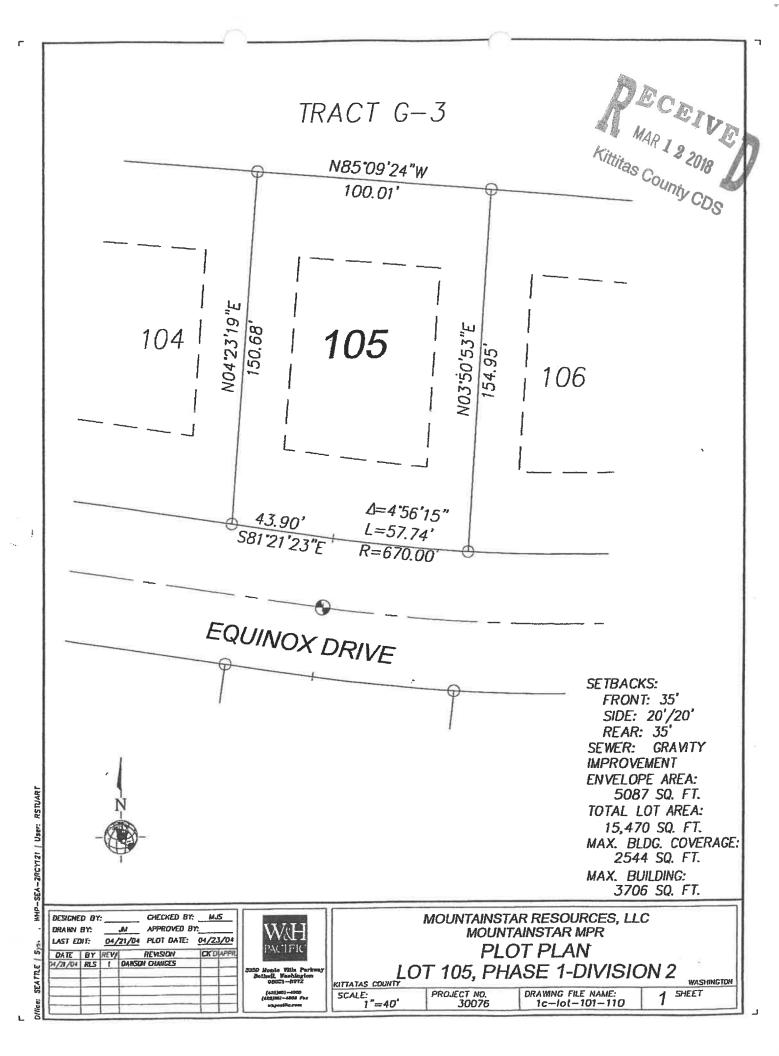
#### **GENERAL APPLICATION INFORMATION**

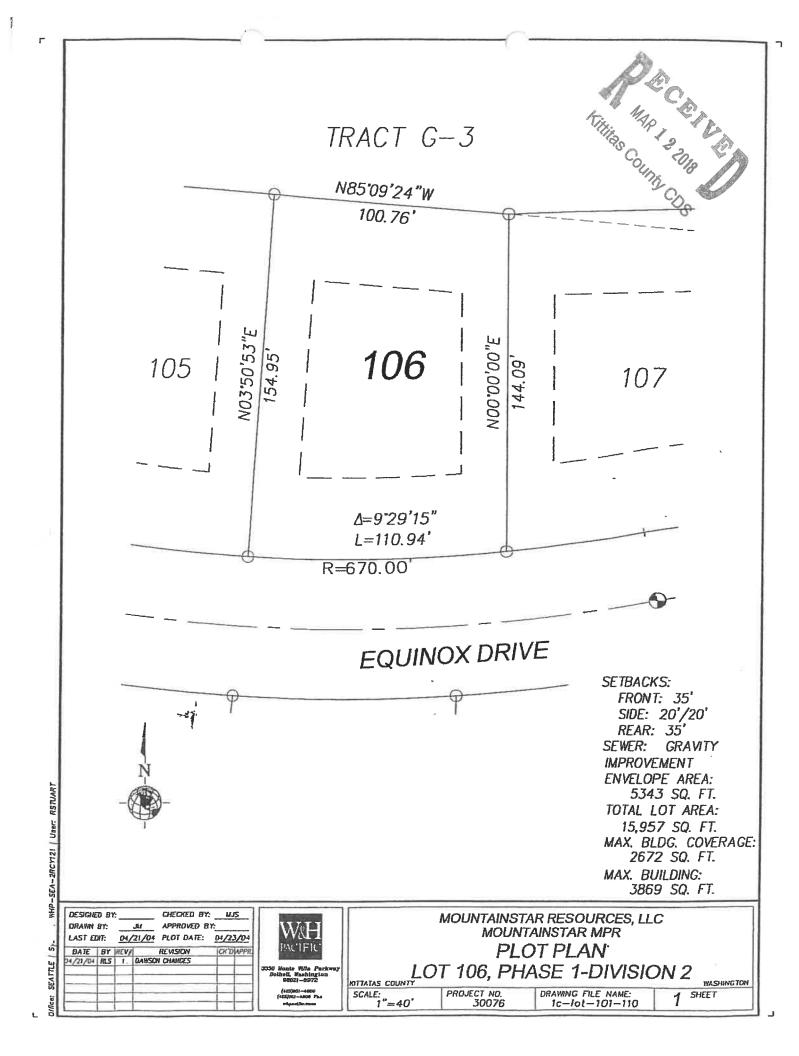
1.		ess and day phone of land owner(s) of record:  re(s) required on application form.
	Name:	Lyle and Sandra Moss
	Mailing Address:	14525 SE 512 St.
	City/State/ZIP:	Bellevue, WA 98006
	Day Time Phone:	(425) 746-8385
	Email Address:	Cougarmen @ comcast. net
2.		ss and day phone of authorized agent, if different from landowner of record: is indicated, then the authorized agent's signature is required for application submittal.
	Agent Name:	
	Mailing Address:	
	City/State/ZIP:	
	Day Time Phone:	
	Email Address:	
3.		ss and day phone of other contact person where or authorized agent.  MAR 1 2 2018
	Name:	Kittitas County CDS
	Mailing Address:	Thinks County CDS
	City/State/ZIP:	
	Day Time Phone:	
	Email Address:	
4.	Street address of pro	perty:
	Address:	Lot 105: 161 Equinox Dr. Lot 106: 121 Equinox Dr. Cle Flum, WA 98922
	City/State/ZIP:	Cle Flum, WA 98922
5.	- 30	oroperty (attach additional sheets as necessary):
6.	Tax parcel numbers:	# 19988 # 19989 (See attached) # 19988 # 19989 (See attached) 105: 15,470 sf Lot 106: 15,957 sf (acres); Combined approx. 0.72 acre
7.	Property size:	105: 15,470 sf Lot 106: 15,957 ST (acres) -; Comboned approx.
8.	Land Use Information	o: County
	Zoning: Residen	L'al Comp Plan Land Use Designation: Single family

Signat (REQ XSignat		Date:    3/6/18   3/6	MAR 1 2 2018  Kittitas County CDS
Signat (REQ XSignat	ture of Land Owner of Record	Date:	MAR 1 2 2018
Signat (REQ XSignat	ture of Land Owner of Record	Date:	MAR 1 2 2018
Signat (REQ	gent or contact person, as applicable. ture of Authorized Agent:		MAR 1 2 2018
		ed to the Land Owner of Record	and copies sent to the authorized
10.	Application is hereby made for permit(s) to a with the information contained in this applinformation is true, complete, and accurate proposed activities. I hereby grant to the a above-described location to inspect the proposed	authorize the activities described holication, and that to the best of e. I further certify that I posses agencies to which this application	my knowledge and belief such s the authority to undertake the
	Aī	THORIZATION	<del></del>
	APPLICANT IS:X OWNERPU	TRCHASERLESSEE	OTHER
	105 and 106) into one lot to allow construction foot for new home.		
	Propose: Cambine parcel #5 19988 and 19989 (16	- 5†\$	
		(Survey Vol, Pg_	)
	Original Parcel Numbers & Acreage	New Acreage (1 parcel num	nber per line)









#### LANGUAGE FOR PARCEL COMBINATION LEGAL DESCRIPTION

Legal Description: Cle Elum WA 98922

Lot 105, of MOUNTAINSTAR PHASE 1, DIVISION 2 (Plat Alteration), in the County of Kittitas, State of Washington, as per plat thereof recorded in Book 9 of Plats, pages 157 through 187, altering plat originally recorded in Book 9 of Plats, pages 8 through 38, records of said County.

And

Lot 106, of MOUNTAINSTAR PHASE 1, DIVISION 2 (Plat Alteration), in the County of Kittitas, State of Washington, as per plat thereof recorded in Book 9 of Plats, pages 157 through 187, altering plat originally recorded in Book 9 of Plats, pages 8 through 38, records of said County.

**Combined Acreage Containing Approximately: .72 Acres** 

MAR 1 2 2018

Kittitas County CDS





**TO: Kittitas County Community Development Services** 

**RE: Parcel Combination Application for our Lots in Suncadia** 

We would like to combine lots 105 and 106 so that we are able to fit our cabin and 2-car garage.

Please let us know if you have any questions; our number is (425) 746-8385.

#### **BRETT WACHSMITH**

Kittitas County Treasurer 205 W 5th AVE Suite 102 Ellensburg WA 98926 509-962-7535

> Interest Date: 03/07/2018 Receipt Date: 03/07/2018

MOSS, LYLE & SANDRA 14525 SE 51ST ST BELLEVUE, WA 98006-3509

> Received By: CECILIA RAHME

Receipt #	Receipt Date	Tax Amount	Interest	Misc Tax	Penalty	Fee	Amount Paid
2018-0749325	03/07/2018	425.89	0.00	19.02	0.00	0.00	444.91
Statement #:	2018-19988	Tax District:	43	Paymen	t Type:	Credit Card	
Parcel #:	19988	Roll Year:	2018	Property	Type:	Real Property	
Situs:	161 EQUINOX DR CLE ELUM						
Legal:	ACRES 0.36; MOUNTAINSTAR,	PH 1, DIV 2, LOT	105; SEC. 20,	TWP. 20, RG	E. 15		
Payment Total:		425.89	0.00	19.02	0.00	0.00	444.91



Page 1 of 1

#### **BRETT WACHSMITH**

Kittitas County Treasurer 205 W 5th AVE Suite 102 Ellensburg WA 98926 509-962-7535

Interest Date:

03/09/2018

Receipt Date:

03/09/2018

MOSS, LYLE & SANDRA

14525 SE 51ST ST BELLEVUE, WA 98006-3509 MAR 1 2 2018

Kittitas County CDS

Received By: AMY CZISKE

Receipt #	Receipt Date	Tax Amount	Interest	Misc Tax	Penalty	Fee	Amount Paid
2018-0749493	03/09/2018	425.89	0.00	19.01 0.00		0.00	444.90
Statement #:	2018-19988	Tax District:	43	Paymen	t Type:	Credit Card	
Parcel #:	19988	Roll Year:	2018	Property	Type:	Real Property	
Situs:	161 EQUINOX DR CLE ELUM					. ,	
Legal:	ACRES 0.36; MOUNTAINSTAR,	PH 1, DIV 2, LOT	105; SEC. 20,	TWP. 20, RG	E. 15		
Payment Total:		425.89	0.00	19.01	0.00	0.00	444.90

#### **BRETT WACHSMITH**

Kittitas County Treasurer 205 W 5th AVE Suite 102 Ellensburg WA 98926 509-962-7535

> Interest Date: 03/02/2018 Receipt Date: 03/02/2018

> > MAR 1 2 2018
> >
> > Kittitas County CDS

ARIAS, MANUEL & LUANNE 14504 SE EASTGATE DR

**BELLEVUE, WA 98006-1564** 

Received By: AMY CZISKE

Receipt #	Receipt Date	Tax Amount	Interest	Misc Tax	Penalty	Fee	Amount Paid
2018-0748396	03/02/2018	427.55	0.00	19.02	0.00	0.00	446.57
Statement # :	2018-19989	Tax District:	43	Paymen	t Type:	Check	
Parcel #:	19989	Roll Year:	2018	Property	Type:	Real Property	
Situs:	121 EQUINOX DR CLE ELUM						
Legal:	ACRES 0.37; MOUNTAINSTAR,	PH 1, DIV 2, LOT	106; SEC. 20,	TWP. 20, RG	E. 15		
Payment Total:		427.55	0.00	19.02	0.00	0.00	446.57

#### **BRETT WACHSMITH**

**Kittitas County Treasurer** 205 W 5th AVE Suite 102 Ellensburg WA 98926 509-962-7535

> Interest Date: 03/09/2018

> Receipt Date: 03/09/2018


**ARIAS, MANUEL & LUANNE** 

**14504 SE EASTGATE DR BELLEVUE, WA 98006-1564**  MAR 1 2 2018

Withhas County CDS

Received By: AMY CZISKE

Receipt #	Receipt Date	Tax Amount	Interest	Misc Tax	Penalty	Fee	Amount Paid
2018-0749492	03/09/2018	427.56	0.00	19.01	0.00	0.00	446.57
Statement #:	2018-19989	Tax District:	43	Payment	Туре:	Credit Card	
Parcel #:	19989	Roll Year:	2018	Property	Type:	Real Property	
Situs:	121 EQUINOX DR CLE ELUM						
Legal:	ACRES 0.37; MOUNTAINSTAR,	PH 1, DIV 2, LOT	106; SEC. 20,	TWP. 20, RGI	E. 15		
Payment Total:		427.56	0.00	19.01	0.00	0.00	446.57



## KITTITAS COUNTY COMMUNITY DEVELOPMENT SERVICES

Receipt Number: CD18-00450

411 N. Ruby St., Suite 2 Ellensburg, WA 98926 509-962-7506 / https://www.co.kittitas.wa.us/cds/ /

Payer/Payee: MOSS, LYLE & SANDRA

14525 SE 51ST ST

BELLEVUE WA 98006-3509

Cashier: RACHEL KANE

Payment Type: CHECK (8581)

Date: 03/13/2018

CB-18-00002	Parcel Combination	161 EQUINOX	DR CLE ELUN		
Fee Desc	ription		Fee Amount	<b>Amount Paid</b>	Fee Balance
Parcel Co	ombination (Public Works)		\$150.00	\$150.00	\$0.00
Parcel Co	ombination		\$590.00	\$590.00	\$0.00
		CB-18-00002 TOTALS:	\$740.00	\$740.00	\$0.00
		TOTAL PAID:		\$740.00	